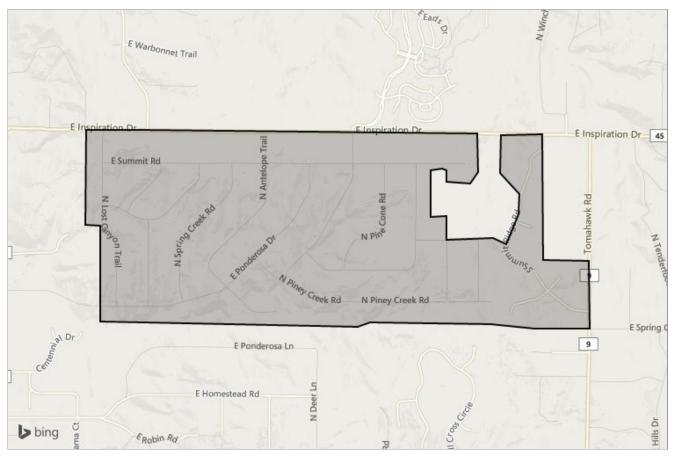


NEIGHBORHOOD REPORT

Ponderosa Hills in CO





Presented by

Caleb Block



Mobile: (720) 260-0977 | Fax: (303) 713-9002

calebblock1835@gmail.com www.realestate.calebblock.net

Cherry Creek Properties LLC 5655 S Yosemite St, Suite 109, Greenwood Village, Colorado







Neighborhood: Housing Stats and Charts

	Ponderosa Hills	Douglas County	Colorado	United States
Median Estimated Home Value	\$586K	\$413K	\$285K	\$319K
Estimated Home Value 12-Month Change	-	11.7%	13.5%	_
Median List Price	_	\$470K	\$299K	\$89.9K
List Price 1-Month Change	_	2.2%	0.3%	_
List Price 12-Month Change	-	8%	10.8%	_
Median Home Age	35	18	37	_
Own	-	81%	66%	66%
Rent	-	19%	34%	34%
\$ Value of All Buildings for which Permits Were Issued	-	\$221M	\$2.61B	\$102B
%Change in Permits for All Buildings	-	42%	22%	2%
%Change in \$ Value for All Buildings	-	22%	26%	7%

Price Range of Homes Sold

This chart shows the distribution of homes reported sold in the past six months within different price ranges in the area of your search. The amount shown for the subject property is sold data where available, or the property's estimated value when sales data are unavailable (such as a non-disclosure state) or provided in range format.

Data Source: Public records data Update Frequency: Monthly

Sales Count By Price Range

\$800K - \$900K 3

\$600K - \$700K 4

\$500K - \$600K 1

Price per Square Foot of Homes Sold

This chart shows the distribution of homes reported sold in the past six months at different prices per square foot in the area of your search.

Data Source: Public records data Update Frequency: Monthly

Sales Count By Price Per Sq Ft

\$300 - \$350 1

\$250 - \$300 4

\$150 - \$200 3

Size of Homes Sold

This chart shows the distribution of homes reported sold in the past six months of different sizes in the area of your search.

Data Source: Public records data Update Frequency: Monthly

Sales Count By Living Area

> 3600 sq. ft. 2

3200 - 3400 sq. ft. 1

2600 - 2800 sq. ft. 3

2400 - 2600 sq. ft. 1

< 2400 sq. ft. 1







Neighborhood Report

Age Range of Homes Sold

This chart shows the distribution of homes reported sold in the past six months of different age ranges in the area of your search.

Data Source: Public records data Update Frequency: Monthly

Sales Count by Age of House



Number of Bedrooms in Homes Sold

This chart shows the distribution of homes reported sold in the past six months, according to the number of bedrooms, in the area of your search.

Data Source: Public records data Update Frequency: Monthly

Sales Count by Bedroom









Neighborhood: People Stats and Charts

	Ponderosa Hills	Douglas County	Colorado	United States
Population	_	287K	5.04M	309M
Population Density per Sq Mi	_	341	48.7	-
Population Change since 2000	_	63.2%	17.2%	9.8%
Median Age	-	37	36	37
Male / Female Ratio	_	50%	50%	49%
High School Graduate	_	14%	22%	28%
2-Year Degree	-	29%	31%	29%
Bachelor Degree	_	37%	23%	18%
Post-graduate Degree	_	18%	13%	11%

Presidential Voting Pattern

This chart shows how residents of a county voted in the 2014 presidential election.

Data Source: USElectionAtlas.org

Update Frequency: Annually

Votes Democrat 36.4% Votes Republican 62.1%







Neighborhood: Economic Stats and Charts

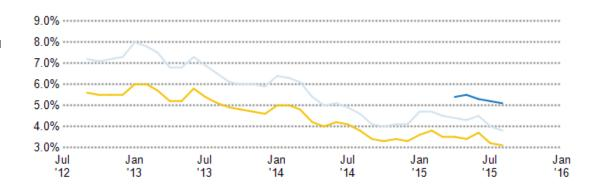
	Ponderosa Hills	Douglas County	Colorado	United States
Income Per Capita	-	\$43,195	\$31,039	\$28,051
Median Household Income	_	\$101,108	\$58,244	\$53,046
Unemployment Rate	_	3.1%	3.8%	5.1%
Unemployment Number	-	5.22K	107K	-
Employment Number	_	165K	2.71M	_
Labor Force Number	_	170K	2.82M	_

Unemployment Rate

This chart shows the unemployment trend in the area of your search. The unemployment rate is an important driver behind the housing market.

Data Source: Bureau of Labor Statistics Update Frequency: Monthly

Douglas County
Colorado
United States

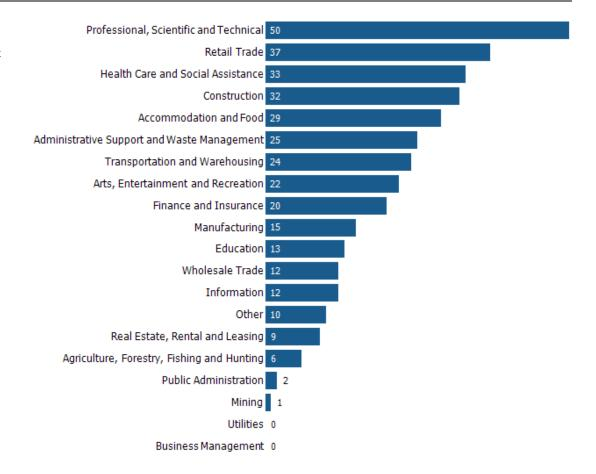


Occupational Categories

This chart shows categories of employment within an area.

Data Source: U.S. Census Update Frequency: Annually

Ponderosa Hills









Neighborhood: Quality of Life Stats and Charts

Quality of Life in -

	Ponderosa Hills	Douglas County	Colorado	United States
Elevation (in feet)	_	6,791	_	_
Annual Rainfall (in inches)	_	17.31	18.43	_
Annual Snowfall (in inches)	-	68.54	51.82	_
Days of Full Sun (per year)	_	125	126	_
Travel Time to Work (in minutes)	_	27	24	25
Water Quality - Health Violations	_	0	_	_
Water Quality - Monitoring and Report Violations	_	6	_	_
Superfund Sites	_	1	24	1,779
Brownfield Sites	-	Yes	Yes	Yes

Walkability Scores (out of 5)

This neighborhood or ZIP code is rated for walking access to general points of interest, reflected in the overall score, plus amenities (such as retail stores) and leisure (such as restaurants and parks). Other factors considered in the scores are street types, weather, public transportation and population density.

Data Source: Maponics
Update Frequency: Quarterly



