

NEIGHBORHOOD REPORT

Stonegate, Colorado





Presented by

Caleb Block



Mobile: (720) 260-0977 | Fax: (303) 713-9002

calebblock1835@gmail.com www.realestate.calebblock.net

Cherry Creek Properties LLC 5655 S Yosemite St, Suite 109, Greenwood Village, Colorado







Neighborhood: Housing Stats and Charts

	Stonegate	Douglas County	Colorado	United States
Median Estimated Home Value	_	\$401K	\$276K	\$319K
Estimated Home Value 12-Month Change	_	9.7%	11.3%	_
Median List Price	_	\$470K	\$300K	\$90K
List Price 1-Month Change	_	2.2%	0.2%	_
List Price 12-Month Change	_	9.3%	11%	0.1%
Median Home Age	_	19	37	_
Own	96%	81%	66%	66%
Rent	4%	19%	34%	34%
Value of All Buildings for which Permits Were Issued	_	\$221M	\$2.61B	\$102B
%Change in Permits for All Buildings	_	42%	22%	2%
%Change in \$ Value for All Buildings	_	22%	26%	7%







Neighborhood: People Stats and Charts

	Stonegate	Douglas County	Colorado	United States
Population	9.33K	287K	5.04M	309M
Population Density per Sq Mi	4.69K	341	48.7	-
Population Change since 2000	48.8%	63.2%	17.2%	9.8%
Median Age	38	37	36	37
Male / Female Ratio	48%	50%	50%	49%
High School Graduate	16%	14%	22%	28%
2-Year Degree	27%	29%	31%	29%
Bachelor Degree	38%	37%	23%	18%
Post-graduate Degree	17%	18%	13%	11%

Population of Children by Age Group

This chart shows the distribution of the population of children by age range — from birth to 17 — in the area of your search.

Data Source: U.S. Census Update Frequency: Annually

Stonegate

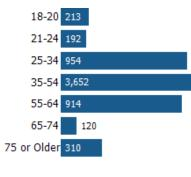


Population of Adults by Age Group

This chart shows the distribution of the population of adults by age range — from 18 to 75-plus — in the area of your search.

Data Source: U.S. Census Update Frequency: Annually

Stonegate

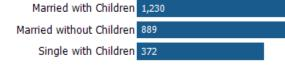


Households With Children

This chart shows the distribution of households with children, categorized by marital status, in the area of your search.

Data Source: U.S. Census Update Frequency: Annually

Stonegate







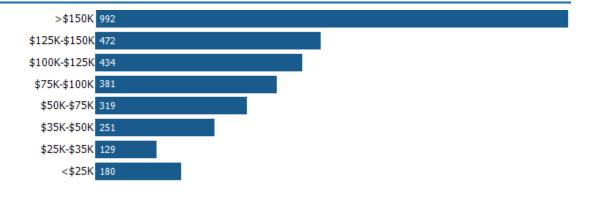
Neighborhood Report

Household Income Brackets

This chart shows annual household income levels within an area.

Data Source: U.S. Census Update Frequency: Annually

Stonegate



Presidential Voting Pattern

Update Frequency: Annually

This chart shows how residents of a county voted in the 2014 presidential election.

Data Source: USElectionAtlas.org

Votes Democrat 36.4%

Votes Republican 62.1%







Neighborhood: Economic Stats and Charts

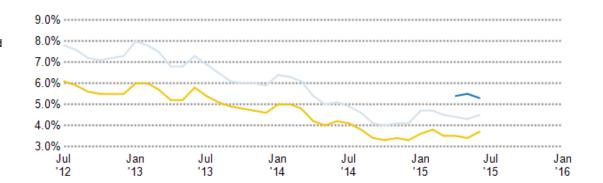
	Stonegate	Douglas County	Colorado	United States
Income Per Capita	\$42,149	\$43,195	\$31,039	\$28,051
Median Household Income	\$115,766	\$101,108	\$58,244	\$53,046
Unemployment Rate	_	3.7%	4.5%	5.3%
Unemployment Number	_	6.26K	129K	=
Employment Number	-	164K	2.71M	-
Labor Force Number	_	170K	2.84M	_

Unemployment Rate

This chart shows the unemployment trend in the area of your search. The unemployment rate is an important driver behind the housing market.

Data Source: Bureau of Labor Statistics Update Frequency: Monthly

Douglas County
Colorado
United States

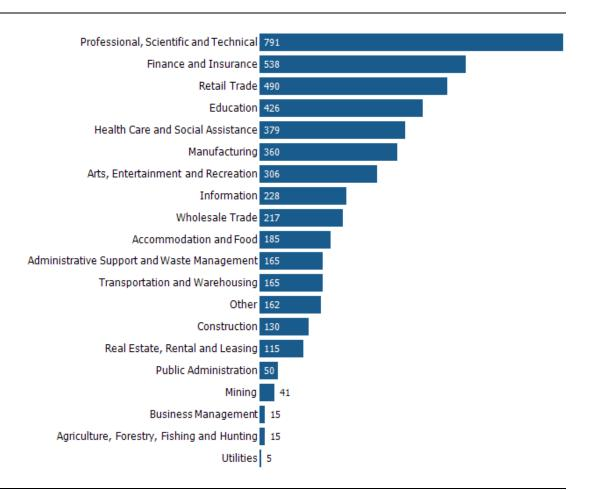


Occupational Categories

This chart shows categories of employment within an area.

Data Source: U.S. Census Update Frequency: Annually

Stonegate









Neighborhood: Quality of Life Stats and Charts

Quality of Life in -

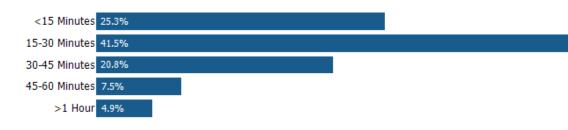
	Stonegate	Douglas County	Colorado	United States
⊟evation (in feet)	5,217	6,791	_	_
Annual Rainfall (in inches)	16	17.31	18.43	_
Annual Snowfall (in inches)	60.05	68.54	51.82	_
Days of Full Sun (per year)	113	125	126	_
Travel Time to Work (in minutes)	23	27	24	25
Water Quality - Health Violations	-	0	_	_
Water Quality - Monitoring and Report Violations	-	6	_	_
Superfund Sites	0	1	24	1,779
Brownfield Sites	No	Yes	Yes	Yes

Average Commute Time

This chart shows average commute times to work, in minutes, by percentage of an area's population.

Data Source: U.S. Census Update Frequency: Annually

Stonegate



How People Get to Work

This chart shows the types of transportation that residents of the area you searched use for their commute.

Data Source: U.S. Census Update Frequency: Annually Drove Alone/Carpool/Motorcycle 4,442

Work at Home 346

Public Transit 179

Bicycle 12

Walk 9



